US ROUTE 4 CORRIDOR

Local Concerns Meeting JUNE 21st, 2023







Agenda

- Welcome + Project Team Introductions
- Project Purpose & Need
- Review of Scope & Schedule
- Existing Conditions Overview
- Discussion of Local Concerns
- Next Steps





Project Team





Jenn Conley

Karen Sentoff

Elisabeth Sundberg

→ Rose O'Brien







Sara Tully

Larry Courcelle

Patti Lancaster

Fred Bagley

Seth Bridge

Ashley Andrews

Ross Gouin





Draft Project Purpose

The purpose of the Town of Mendon US Route 4 Corridor Scoping Study is to identify improvements to enhance safety for all users along and across the US Route 4 corridor through the Town of Mendon while enhancing access to the Village District and recreational resources.













Draft Project Needs

The need for this project is driven by the deficiencies in the current transportation infrastructure and a need for comprehensive corridor planning. These needs are articulated below:

- No Pedestrian and Bicycle Accommodations: The corridor lacks safe crossings, sidewalks, and bike lanes. There are many commercial and recreational resources along the corridor with no designated places to safely cross.
- **Vehicular Traffic Calming**: There are ongoing speeding issues along the corridor (85th percentile 55-64 mph) that create an inhospitable environment for cyclists and pedestrians.
- Access Management & Intersection Operations: Frequent vehicular access points create additional conflicts for cyclists and pedestrians traveling along the corridor.
- **Transit Improvements**: The corridor is served by Marble Valley Regional Transit System, however, stops along the corridor lack formal accommodations.















Project Schedule

- Project Kick-off Meeting
- Document Existing Conditions
- Identify Resource Constraints
- Local Concerns Meeting
- Develop Conceptual Alternatives
- Alternatives Presentation Meeting
- Draft Report Preparation
- Final Public Meeting
- Final Report Preparation

May 2023

In progress

In progress

<u>Today</u>

July - September 2023

September 2023

October 2023

January 2024

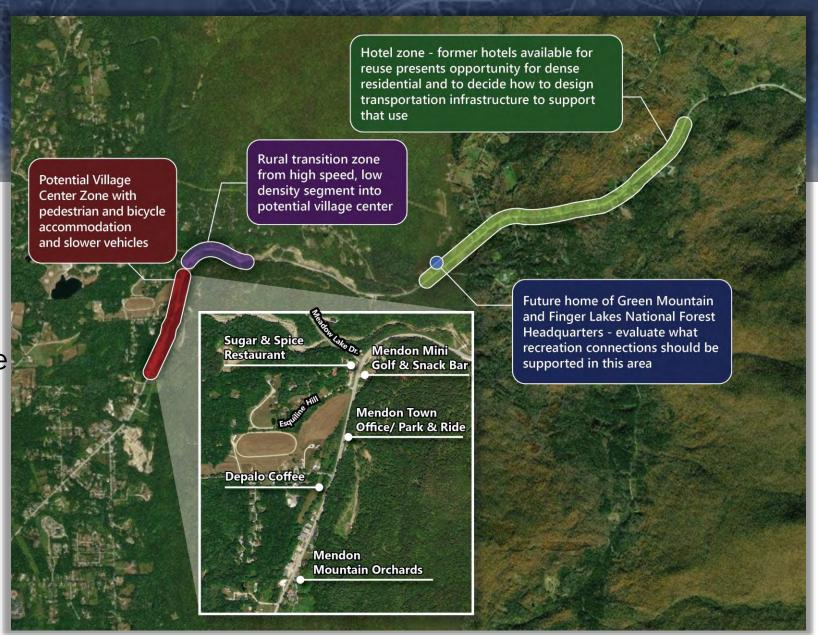
February 2024





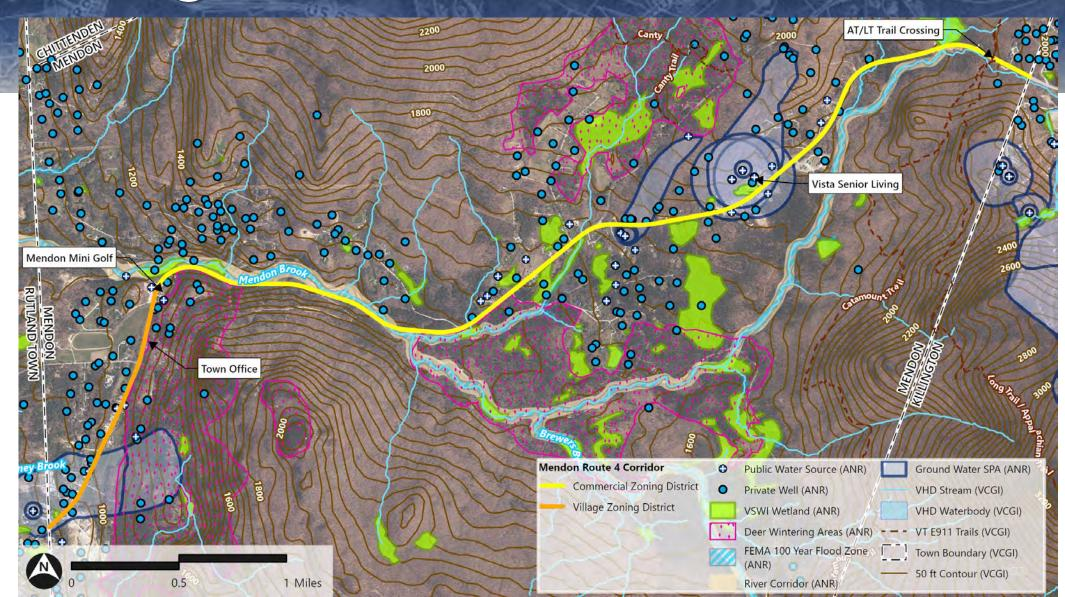
Project Area

The project area includes 6 miles along US Route 4 in the Town of Mendon from the Rutland Town to Killington town lines.





Existing Conditions- Environmental



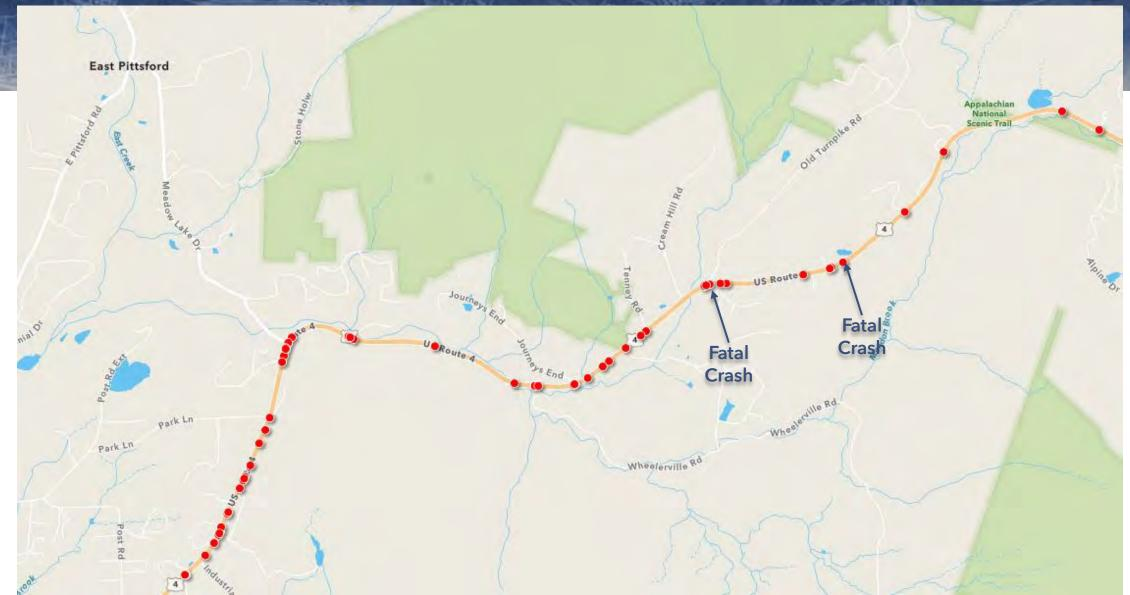


Existing Conditions- Traffic & Safety

- 2021 AADT along US Route 4 in Mendon varies from 10,187-11,532 vehicles per day according to the VTrans Route Log
- 67 Crashes from 2018-2022
 - 6 involving speeding or aggressive driving
 - 2 Fatal Crashes
 - 1 involving a pedestrian



Existing Conditions- Traffic & Safety





Existing Conditions- Bicycle & Pedestrian Facilities

- There are no bicycle or pedestrian facilities along US-4 in Mendon.
- Recreation Resources
 - Catamount Trail
 - Long Trail
 - Appalachian Trail
 - VAST
 - Future Green Mtn National Forest HQ
 - Future Velomont Trail crossing





Existing Conditions- Previous Studies

Mendon on the Move


identified that residents want to:

- Boost Outdoor Recreation
- Reimagine and Improve the Route 4 Corridor

Mendon on the Move Report and Action Plan ~ June 2021 Produced by the Vermont Council on Rural Development


Rutland Regional Plan identified:

 Unsafe intersections/ highway segments along Route 4 in Mendon

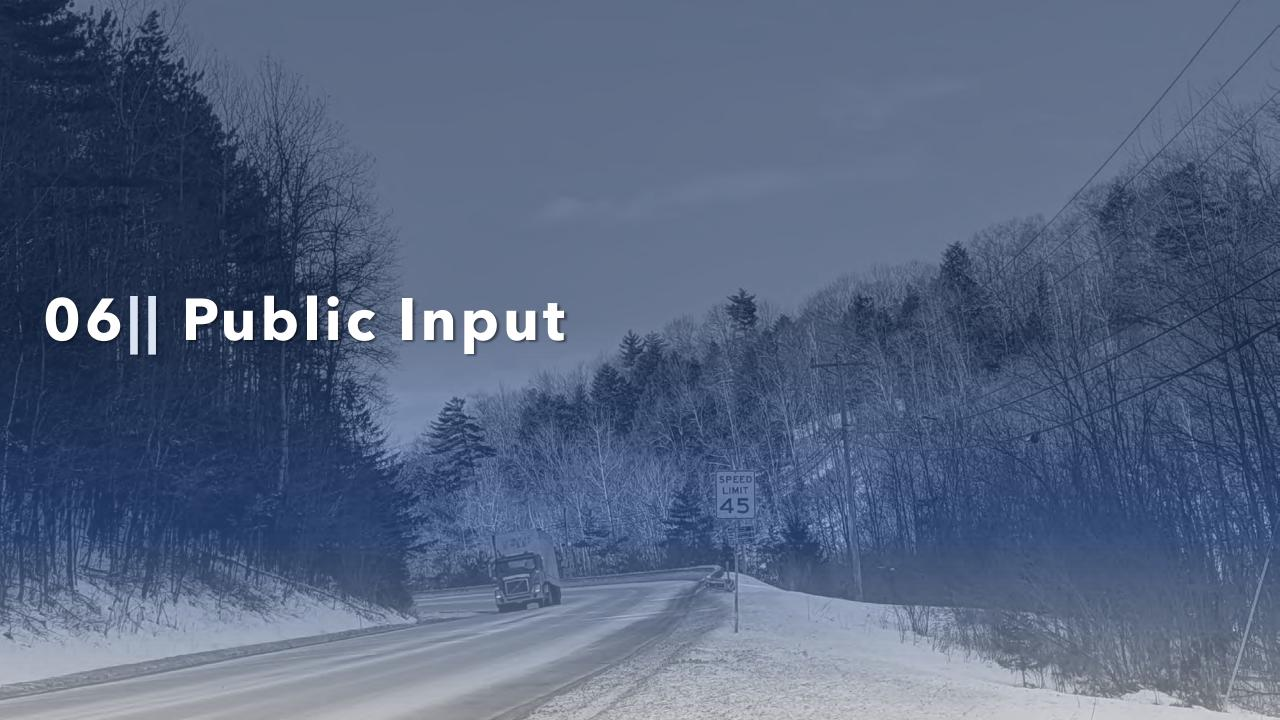


Mendon Town Plan identified that:

 Bicycle and pedestrian travel are critical elements in creating a balanced and resilient transportation network.














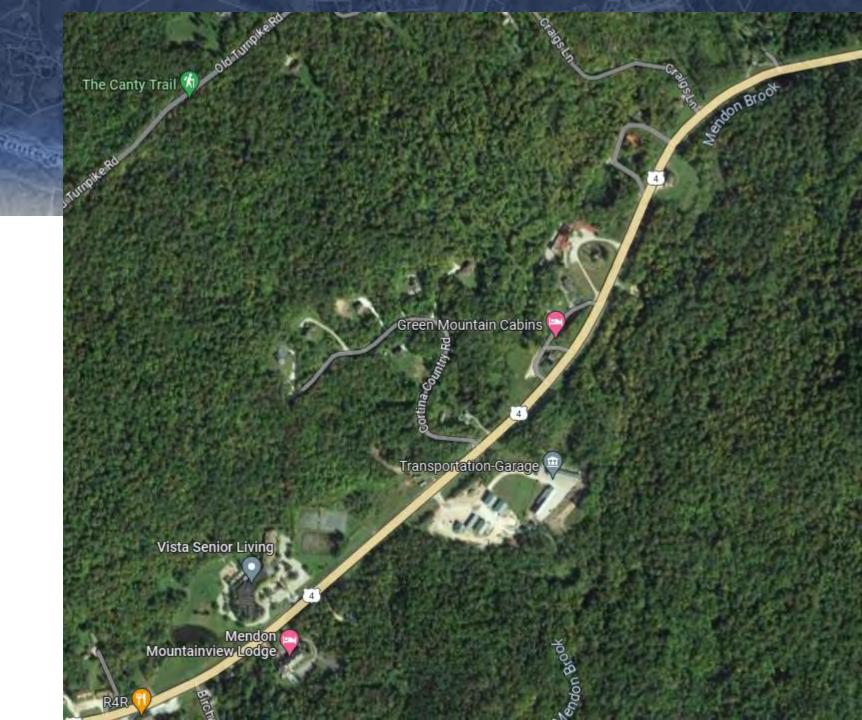


















Next Steps

- Finalize Purpose and Need Statement
- Develop Alternatives
- Identify Resource Constraints & Permitting Requirements
- Alternatives Presentation Meeting Fall 2023



Stay Connected!



RUTLAND REGIONAL PLANNING COMMISSION

Steffanie Bourque

Project Manager

sbourque@rutlandrpc.org



Jenn ConleyProject Manager

jconley@vhb.com